

Staff Report for Decision

File Number: OCP86 and RA384

DATE OF MEETING May 07, 2018

AUTHORED BY BRIAN ZUREK, PLANNER

SUBJECT OFFICAL COMMUNITY PLAN AMENDMENT APPLICATION OCP86

AND REZONING APPLICATION RA384 - 801, 1150, AND

1151 NANAIMO LAKES ROAD

OVERVIEW

Purpose of Report

To present for Council's consideration concurrent Official Community Plan and Zoning Bylaw amendment applications to designate portions of 801, 1150, and 1151 Nanaimo Lakes Road as parkland.

Recommendation

- That "Official Community Plan Amendment Bylaw 2018 No. 6500.036" (OCP86 To re-designate from Resource Protection to Parks and Open Space a portion of 801, 1150, and 1151 Nanaimo Lakes Road; and to designate a separate portion of 801 Nanaimo Lakes Road as Parks and Open Space) pass first reading;
- 2. That "Official Community Plan Amendment Bylaw 2018 No. 6500.036" pass second reading:
- 3. That "Zoning Amendment Bylaw 2018 No. 4500.114" [RA384 To rezone a portion of 801 and 1150 Nanaimo Lakes Road from Rural Resource (AR1) to Parks, Recreation and Culture One (PRC1); to rezone a portion of 801, 1150, and 1151 Nanaimo Lakes Road from Rural Resource (AR1) to Parks, Recreation and Culture Two (PRC2); and to rezone a portion of 1151 Nanaimo Lakes Road from Community Service Two (CS2) to Parks, Recreation and Culture Two (PRC2)] pass first reading;
- 4. That "Zoning Amendment Bylaw 2018 No. 4500.114" pass second reading;
- 5. That "Park Dedication Bylaw 2018 No. 7259" (To dedicate land for park purposes) pass first reading:
- 6. That "Park Dedication Bylaw 2018 No. 7259" pass second reading; and,
- 7. That "Park Dedication Bylaw 2018 No. 7259" pass third reading.

BACKGROUND

Council, at its Regular Meeting of 2017-AUG-14, endorsed Resolution No. 36017 as follows:

"That Council:

direct Staff to amend the proposed land use designations for 801, 1150, and 1151 Nanaimo Lakes Road by designating properties, except the specific lands under negotiation for lease with Nanaimo Search and Rescue and the Reservoir Proper, as Park and Open Space as shown on the attached schedule, titled Attachment A, Map showing proposed land use designations; and.



2. direct Staff to proceed with the designation of park and open space lands as shown on the amended schedule, including amendments to the Official Community Plan, Zoning Bylaw, and the preparation of a Park Dedication Bylaw."

Following Council's direction, Staff have prepared concurrent applications for an Official Community Plan (OCP) amendment and a rezoning application for portions of the former Greater Nanaimo Water District Lands addressed as 801, 1150, and 1151 Nanaimo Lakes Road.

DISCUSSION

Subject Properties

Location	The subject properties are located south of the Colliery Dam Park near the intersection of Nanaimo Lakes Road and the Nanaimo Parkway.	
Total Lot Area	96.08ha	
Current OCP Designations	Resource Protection, Parks and Open Space, Undesignated	
Current Zones	Rural Resource - AR1, Community Service Two (CS2)	
Proposed OCP Designation	Parks and Open Space	
Proposed Zone	Parks, Recreation and Culture 1 and 2 (PRC1 and PRC2)	

The subject properties are located adjacent to the Colliery Dam in south Nanaimo (Attachments A and B). A portion of the south and west property boundaries coincides with the City's Urban Containment Boundary. Adjacent land uses are Neighbourhood, and Parks and Open Space. The subject properties are outside of the Harewood Neighbourhood Plan area.

The Greater Nanaimo Water District (GNWD) disbanded in 2004 and subsequently transferred the subject properties to the City. The GNWD lands included seven parcels. The Nanaimo Parkway separates (hooks) two legal parcels. Additionally, covenants further define two areas [the proposed Nanaimo Search and Rescue (NSAR) site (Attachment C), and the existing Nanaimo Animal Shelter] on separate parcels. In total, the former GNWD lands include eleven polygons (Attachment D). The table below describes each area:

CIVIC ADDRESS	MAP AREA	DESCRIPTION	PROPOSED OCP DESIGNATION	PROPOSED ZONE
801 Nanaimo Lakes Road	1a	North of and adjacent to the Nanaimo Parkway	Parks and Open Space	PRC1
	1b	South of and adjacent to the Nanaimo Parkway	Parks and Open Space	PRC2
	1c*	Reservoir #1	No Change (Excluded)	No Change (Excluded)
	1d	West of and adjacent to Nanaimo Lakes Road	Parks and Open Space	PRC2
1150 Nanaimo Lakes Road	2a	North of and adjacent to the Nanaimo Parkway	No Change (Parks and Open Space)	PRC1
	2b	South of and adjacent to the Nanaimo Parkway	Parks and Open Space	PRC2
	2c*	Nanaimo Animal Shelter Covenant Area	No Change (Excluded)	No Change (Excluded)



1151 Nanaimo Lakes Road	3a*	Parks Yard and Proposed Nanaimo Search and Rescue site Covenant Area	No Change (Excluded)	No Change (Excluded)
	3b	Between Nanaimo Lakes Road and existing Parks Yard	Parks and Open Space	PRC2
	3c	West of Nanaimo Lakes Road	Parks and Open Space	PRC2
	3d	East of Nanaimo Lakes Road and adjacent to Reservoir #1	Parks and Open Space	PRC2

^{*}Areas described in bold text are excluded from the proposed development applications

Proposed Development

At Council's direction, Staff propose to designate the majority of the subject properties as parkland. The formal designation requires amendments to the Future Land Use Plan (Map 1) of the OCP and the Zoning Bylaw. Council requested Staff to prepare a Park Dedication Bylaw to provide additional protection to the proposed parkland.

Council Resolution No. 36017 excluded Reservoir No. 1 (1c) and a portion of the lot containing the proposed NSAR site (3a) from the development applications. The City of Nanaimo is currently negotiating a lease with NSAR for the long-term use of a portion of the existing Parks yard.

Additionally, Staff propose to exclude the portion of 1150 Nanaimo Lakes Road containing the existing Nanaimo Animal Shelter (2c) from the proposed amendments. The Zoning Bylaw permits the Nanaimo Animal Shelter to operate (animal shelter) in the existing Rural Resource – AR1 zone; however, the Zoning Bylaw does not permit the use in the Parks, Recreation and Culture 2 – PRC2 zone.

Official Community Plan

The hooked portions of 801 Nanaimo Lakes Road (1a, 1b) and Reservoir No. 1 (1c) are undesignated on the Future Land Use Plan (Map 1) of the OCP. The OCP designates the remaining 801 Nanaimo Lakes Road parcel (1d) as Resource Protection.

The OCP designates the northern portion of 1150 Nanaimo Lakes Road (2a) as Parks and Open Space, and the southern portion of 1150 Nanaimo Lakes Road (2b, 2c) as Resource Protection.

The OCP designates 1151 Nanaimo Lakes Road (3a, 3b, 3c, 3d) as Resource Protection.

Excluding Reservoir No. 1 (1c), the proposed NSAR site (3a), and the existing Nanaimo Animal Shelter (2c), Staff propose to designate the subject properties as Parks and Open Space (Attachment E).



Zoning Bylaw

The Zoning Bylaw designates 801 Nanaimo Lakes Road (1a, 1b, 1c, 1d) and 1150 Nanaimo Lakes Road (2a, 2b, 2c), and the southern two portions of 1151 Nanaimo Lakes Road (3c, 3d) as Rural Resource - AR1. The Zoning Bylaw designates the northern two portions of 1151 Nanaimo Lakes Road (3a, 3b) as Community Service Two-CS2.

Staff propose to rezone the northeastern portion of 801 Nanaimo Lakes Road (1a) and the northern portion of 1150 Nanaimo Lakes Road (2a) to Parks, Recreation and Culture 1 - PRC1 (Attachment F). This zone allows for recreational and educational uses that are compatible with the natural features of the park.

Excluding Reservoir No. 1 (1c), Staff propose to rezone the remaining portions of 801 Nanaimo Lakes Road as Parks Recreation and Culture 2—PRC2. Excluding the Nanaimo Animal Shelter (2c), Staff propose to rezone the remaining portion of 1150 Nanaimo Lakes Road as Parks, Recreation and Culture 2 - PRC2. Excluding the proposed NSAR site (3a), Staff propose to rezone the remaining portions of 1151 Nanaimo Lakes Road to Parks, Recreation and Culture 2 - PRC2 (Attachment F). This zone allows for recreational and cultural uses within the park.

Rationale for the proposed amendments to the OCP and the Zoning Bylaw are included as Attachment G.

Approval Process

Under Section 30 of the *Community Charter*, Council can dedicate real property as parkland by adopting a bylaw with a vote of at least two-thirds of all members of Council. Once "Park Dedication Bylaw 2018 No. 7259" is adopted, Council may only remove the Park Dedication Bylaw with the approval of its electors, either by alternate approval process or referendum.

As per Part 14 of the BC *Local Government Act* (2015), when considering an amendment to the OCP, local governments must provide one or more opportunities for consultation with organizations/authorities that may be affected by the amendment. Staff invited comment from the following agencies on the concurrent applications: Vancouver Island Health Authority, Snuneymuxw First Nation, School District 68, and the Ministry of Transportation and Infrastructure.

The Community Planning and Development Committee has not yet reviewed the application.

The zoning amendment application has been posted on the City's website, *What's Building in My Neighbourhood?*



SUMMARY POINTS

- At Council's direction, Staff propose to designate the majority of the former Greater Nanaimo Water District Lands as parkland by amending the OCP and Zoning Bylaw.
- Council Resolution No. 36017 directed Staff to exclude Reservoir No. 1 and the existing Parks Yard/future Nanaimo Search and Rescue site from the proposed amendments.
- Additionally, Staff propose to exclude the area surrounding the existing Nanaimo Animal Shelter from the proposed amendments.

ATTACHMENTS

ATTACHMENT A: Location Plan ATTACHMENT B: Aerial Photo

ATTACHMENT C: Reservoir No. 1 and Former GNWD Service Buildings ATTACHMENT D: Greater Nanaimo Water District Lands Overview

ATTACHMENT E: Proposed OCP Amendments

ATTACHMENT F: Proposed Zoning Bylaw Amendments

ATTACHMENT G: Letter of Rationale - OCP and Rezoning Amendments

"Official Community Plan Amendment Bylaw 2018 No. 6500.036"

"Zoning Amendment Bylaw 2018 No. 4500.114"

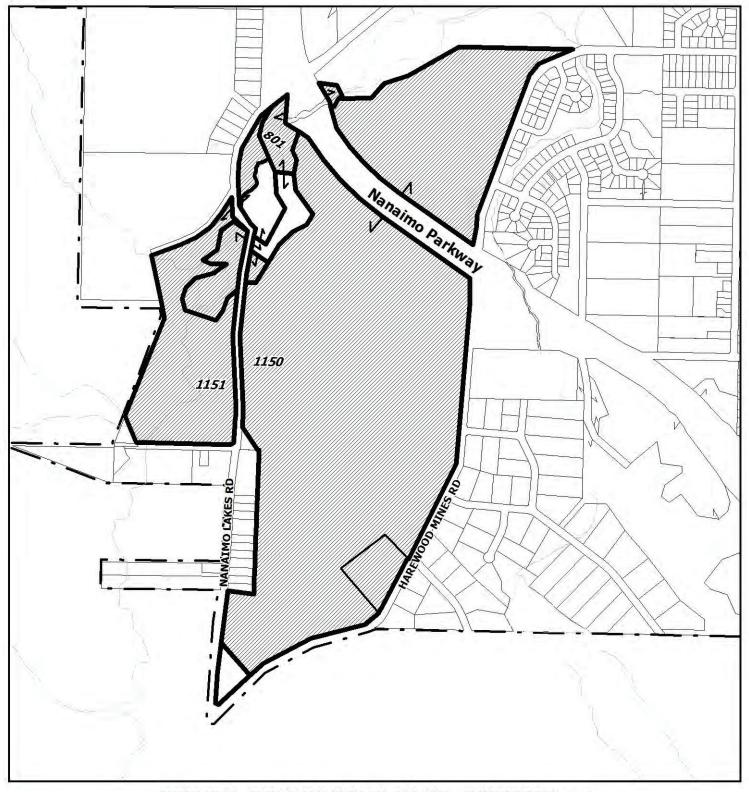
"Park Dedication Bylaw 2018 No. 7259"

Submitted by: Concurrence by:

Bruce Anderson Dale Lindsay

Manager, Community and Cultural Planning Director, Community Development

ATTACHMENT A



OFFICIAL COMMUNITY PLAN NO. OCP00086 and REZONING APPLICATION NO. RA000384

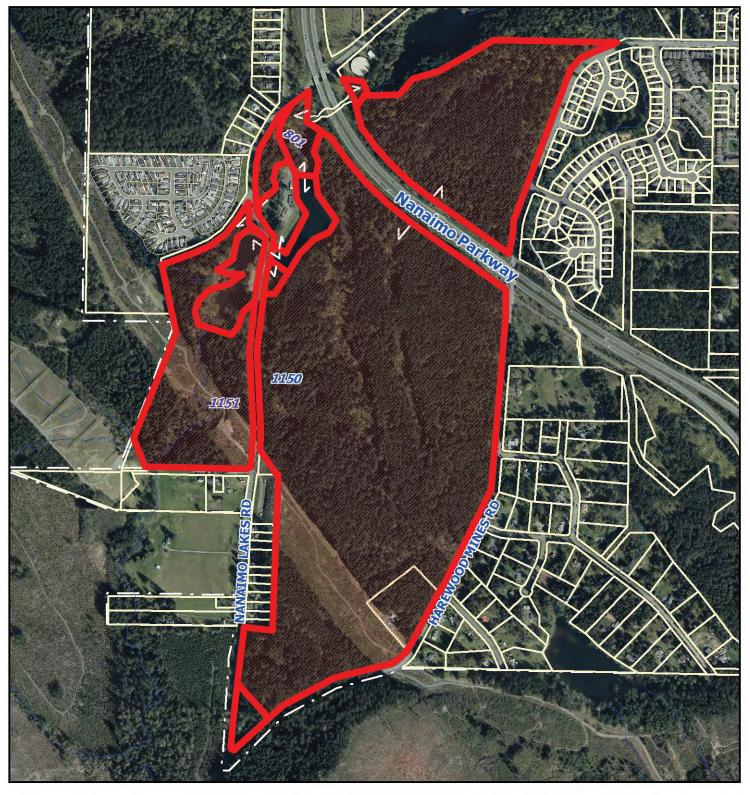


LOCATION PLAN

Civic: 801, 1150 and 1151 Nanaimo Lakes Road



ATTACHMENT B

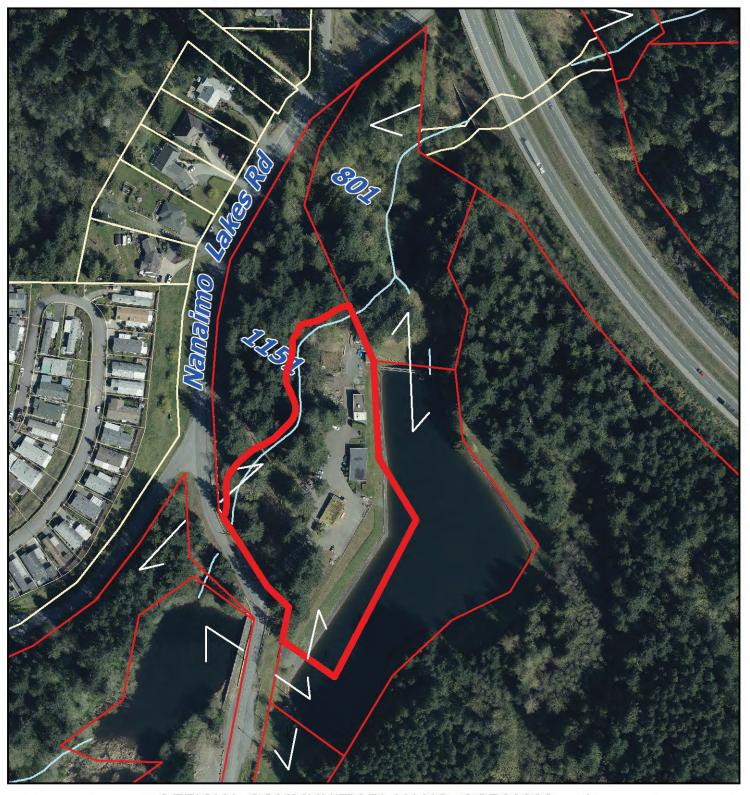


OFFICIAL COMMUNITY PLAN NO. OCP00086 and REZONING APPLICATION NO. RA000384





ATTACHMENT C



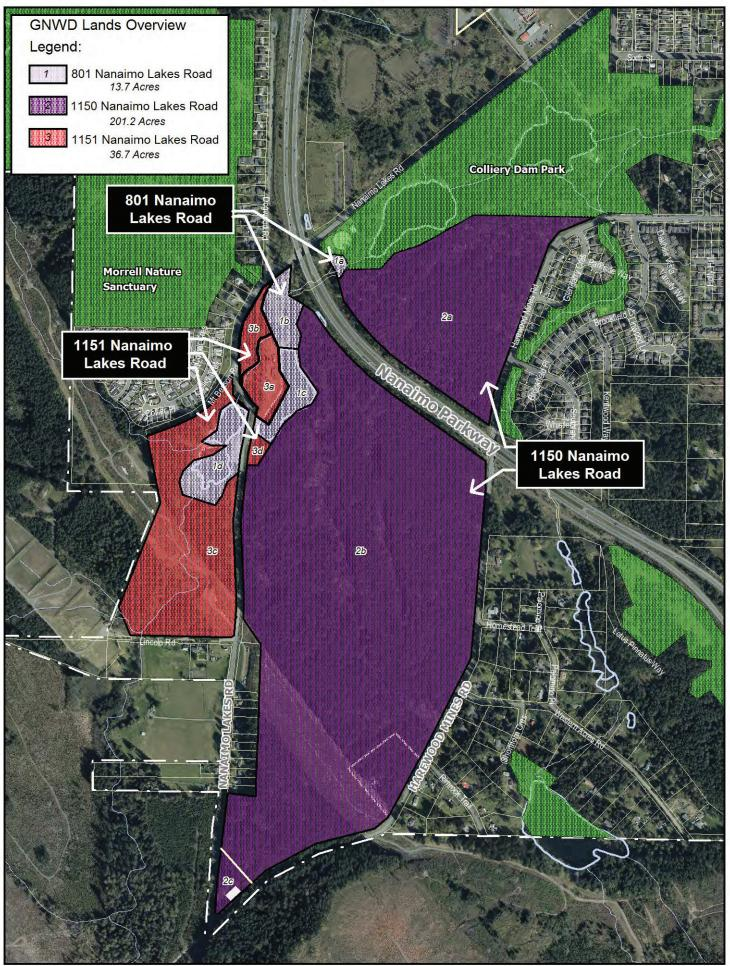
OFFICIAL COMMUNITY PLAN NO. OCP00086 and REZONING APPLICATION NO. RA000384



RESERVOIR NO. 1 and PROPOSED NSAR LEASE SITE

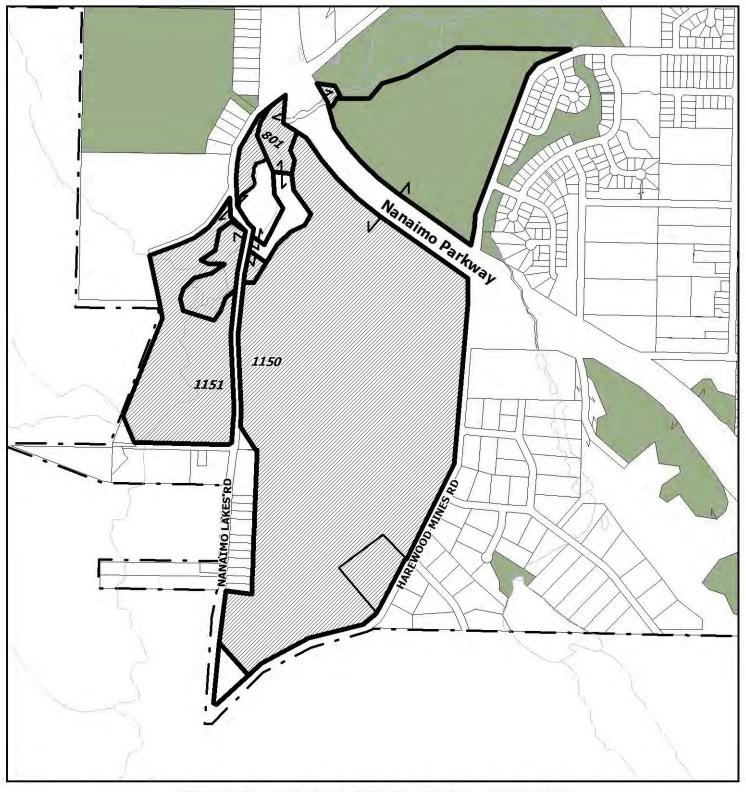
Civic: 801, 1150 and 1151 Nanaim_{S7}Lakes Road

ATTACHMENT D



38

ATTACHMENT E



OFFICIAL COMMUNITY PLAN NO. OCP00086



PROPOSED OCP AMENDMENTS

Civic: 801, 1150 and 1151 Nanaimo Lakes Road

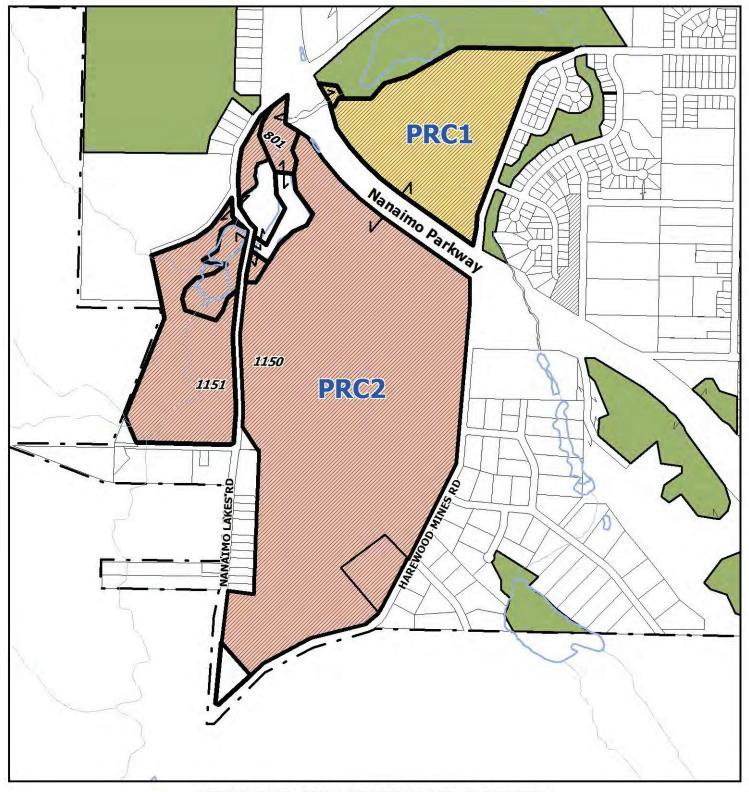


Proposed Parks & Open Spaces



Existing Parks & Open Spaces

ATTACHMENT F



REZONING APPLICATION NO. RA000384

PROPOSED ZONING BYLAW AMENDMENTS

Civic: 801, 1150 and 1151 Nanaimo Lakes Road



Proposed Park Zoning PRC1 and PRC2



ATTACHMENT G

LETTER OF RATIONALE: OCP AND REZONING AMENDMENTS
801, 1150, AND 1151 NANAIMO LAKES ROAD – GREATER NANAIMO WATER DISTRICT LANDS

The lands at 801, 1150 and 1151 Nanaimo Lakes Road (GNWD Lands) total 97 hectares were transferred to the City of Nanaimo in 2004 when the Greater Nanaimo Water District was disbanded.

Because water supply infrastructure is constantly upgraded to keep up with evolving technologies, the GNWD Lands are no longer needed for current or future water supply storage. Council previously approved the portion of 1150 Nanaimo Lakes Road north of the parkway to be designated as future parks and open space to compensate for the loss of park land to construct the new Reservoir No.1 in Colliery Dam Park.

As part of a public consultation process in the fall of 2016 and winter of 2017, strong support was expressed for the remaining GNWD Lands to being added to the City park system. In addition, archeological and environmental background studies have identified a number of significant features of cultural value and environmentally sensitive areas representative of a coastal Douglas fir forest that should receive protection.

Given these reasons and Council direction, the GNWD lands should be formally incorporated into the Parks system at this time.

Rob Lawrance Parks and Open Space Planner City of Nanaimo

September 1, 2017